M-695

Formerly Utilized Sites Remedial Action Program (FUSRAP)

ADMINISTRATIVE RECORD

for the Maywood Site, New Jersey



US Army Corps of Engineers.

M-69:

ORNL/RASA-88/82

HEALTH AND SAFETY RESEARCH DIVISION

Nuclear and Chemical Waste Programs (Activity No. AH 10 05 00 0; ONLWCO1)

RESULTS OF THE RADIOLOGICAL SURVEY AT THE ELECTRIC SUBSTATION ON WEST CENTRAL AVENUE, MAYWOOD, NEW JERSEY (MJ039)

R. D. Foley and J. W. Crutcher

Date Published – June 1989

Investigation Team

R. E. Swaja – Measurement Applications and Development Manager W. D. Cottrell – FUSRAP Project Director R. D. Foley – Field Survey Supervisor

Survey Team Members

A. C. Butler*	P. F. Tiner
R. A. Mathis	M. E. Ward†
W. H. Shinpaugh [†]	W. Winton

*Former employee of Martin Marietta Energy Systems, Inc. †Don Stone and Associates, Inc.

Work performed by the MEASUREMENT APPLICATIONS AND DEVELOPMENT GROUP

Prepared by the OAK RIDGE NATIONAL LABORATORY Oak Ridge, Tennessee 37831-6285 operated by MARTIN MARIETTA ENERGY SYSTEMS, INC. for the U. S. DEPARTMENT OF ENERGY under contract DE-AC05-84OR21400

CONTENTS

LIST OF FIGURES	v
LIST OF TABLES	vii
	ix
	xi
INTRODUCTION	1
SURVEY METHODS	2
SURVEY RESULTS	2
Gamma Radiation Levels	2
-	3
Auger Hole Soil Samples and Gamma Logging	3
SIGNIFICANCE OF FINDINGS	3
REFERENCES	4

1.

LIST OF FIGURES

1	Gamma radiation levels (μ R/h) measured on the surface at the Electric Substation on West Central Avenue, Maywood, New Jersey (MJ039)	•	5
2	Diagram showing locations of soil samples taken at the Electric Substation on West Avenue, Maywood, New Jersey (MJ039)	•	6
3	Gamma profile for auger hole 1 (MJ039A1) at the Electric Substation on West Central Avenue, Maywood, New Jersey	•	7
4	Gamma profile for auger hole 2 (MJ039A2) at the Electric Substation on West Central Avenue, Maywood, New Jersey	•	8
5	Gamma profile for auger hole 3 (MJ039A3) at the Electric Substation on West Central Avenue, Maywood, New Jersey	•	9
6	Gamma profile for auger hole 4 (MJ039A4) at the Electric Substation on West Central Avenue, Maywood, New Jersey	•	10
7	Gamma profile for auger hole 5 (MJ039A5) at the Electric Substation on West Central Avenue, Maywood, New Jersey		11
8	Gamma profile for auger hole 6 (MJ039A6) at the Electric Substation on West Central Avenue, Maywood, New Jersey	•	12

1.0

LIST OF TABLES

	Applicable guidelines for protection against radiation	
2	Background radiation levels for the northern New Jersey area	13
3	Concentrations of radionuclides in soil at the Electric Substation on West Central Avenue, Maywood, New Jersey (MJ039)	14

vii

ACKNOWLEDGMENTS

Research for this project was sponsored by the Division of Facility and Site Decommissioning Projects, U.S. Department of Energy, under contract DE-AC05-84OR21400 with Martin Marietta Energy Systems, Inc. The authors wish to acknowledge the support of J. E. Baublitz, Acting Director, Office of Remedial Action and Waste Technology; J. J. Fiore, Director, Division of Facility and Site Decommissioning Projects; and members of their staffs. The authors also appreciate the contributions of D. A. Roberts and T. R. Stewart of the Measurement Applications and Development Group; A. C. Butler and B. S. Ellis, former employees of Martin Marietta Energy Systems, Inc.; and W. H. Shinpaugh and M. E. Ward of Don Stone and Associates, Inc., for participation in the collection, analyses, and reporting of data for this survey.

ABSTRACT

Maywood Chemical Works (MCW) of Maywood, New Jersey, generated process wastes and residues associated with the production and refining of thorium and thorium compounds from monazite ores from 1916 to 1956. MCW supplied rare earth metals and thorium compounds to the Atomic Energy Commission and various other government agencies from the late 1940s to the mid-1950s. Area residents used the sandlike waste from this thorium extraction process mixed with tea and cocoa leaves as mulch in their yards. Some of these contaminated wastes were also eroded from the site into Lodi Brook. At the request of the U.S. Department of Energy (DOE), a group from Oak Ridge National Laboratory conducts investigative radiological surveys of properties in the vicinity of MCW to determine whether a property is contaminated with radioactive residues, principally ²³²Th, derived from the MCW site. The survey typically includes direct measurement of gamma radiation levels and soil sampling for radionuclide analyses. The survey of this site, the Electric Substation on West Central Avenue, Maywood, New Jersey (MJ039), was conducted during 1988.

Results of the survey indicated scattered radiation or "shine" from a storage pile, located off the property, containing residual radioactive material. Lead-shielded measurements showed radioactivity in the range of normal background for the northern New Jersey area. Radiological assessments of soil samples from the site demonstrate no radionuclide concentrations in excess of DOE Formerly Utilized Sites Remedial Action Program criteria.

RESULTS OF THE RADIOLOGICAL SURVEY AT THE ELECTRIC SUBSTATION ON WEST CENTRAL AVENUE, MAYWOOD, NEW JERSEY (MJ039)

INTRODUCTION

From 1916 to 1956, process wastes and residues associated with the production and refining of thorium and thorium compounds from monazite ores were generated by the Maywood Chemical Works (MCW), Maywood, New Jersey. During the latter part of this period, MCW supplied rare earth metals and thorium compounds to various government agencies. In the 1940s and 1950s, MCW produced thorium and lithium, under contract, for the Atomic Energy Commission (AEC). These activities ceased in 1956, and, approximately three years later, the 30-acre real estate was purchased by the Stepan Company. The property is located at 100 Hunter Avenue in a highly developed area in Maywood and Rochelle Park, Bergen County, New Jersey.

During the early years of operation, MCW stored wastes and residues in lowlying areas west of the processing facilities. In the early 1930s, these areas were separated from the rest of the property by the construction of New Jersey State Highway 17. The Stepan property, the interim storage facility, and several vicinity properties have been designated for remedial action by the U.S. Department of Energy (DOE).

The waste produced by the thorium extraction process was a sandlike material containing residual amounts of thorium and its decay products, with smaller quantities of uranium and its decay products. During the years 1928 and 1944 to 1946, area residents used these process wastes mixed with tea and cocoa leaves as mulch in their lawns and gardens. In addition, some of the contaminated wastes were apparently eroded from the site into Lodi Brook and carried downstream.

As a result of the Energy and Water Appropriations Act of Fiscal Year 1984, the property discussed in this report and properties in its vicinity contaminated with residues from the former MCW were included as a decontamination research and development project under the DOE Formerly Utilized Sites Remedial Action Program. As part of this project, DOE is conducting radiological surveys in the vicinity of the site to identify properties contaminated with residues derived from the MCW. The principal radionuclide of concern is thorium-232. The radiological surveys discussed in this report are part of that effort and were conducted, at the request of DOE, by members of the Measurements Applications and Development Group of Oak Ridge National Laboratory.

A radiological survey of the Electric Substation on West Central Avenue, Maywood, New Jersey, was conducted during 1988. The survey and sampling of the ground surface were carried out on May 4, 1988, and the follow-up subsurface investigation was performed on June 10, 1988.

^{*}The survey was performed by members of the Measurement Applications and Development Group of the Health and Safety Research Division at Oak Ridge National Laboratory under DOE contract DE-AC05-84OR21400.

SURVEY METHODS

The radiological survey of the property included (1) a gamma scan of the entire property outdoors at the soil surface, and measurements 1 m above the surface, (2) collection of surface and subsurface soil samples, and (3) gamma profiles of auger holes. The survey methods followed the plan outlined in Reference 1. No indoor survey measurements were performed.

Using a portable gamma scintillation meter, ranges of measurements were recorded for areas of the property surface. If the gamma readings were elevated, a biased soil sample was taken at the point showing the highest gamma radiation level. Systematic soil samples were taken at various locations on the property, irrespective of gamma radiation levels.

To define the extent of possible subsurface soil contamination, auger holes were drilled to depths of approximately 3 m. A plastic pipe was placed in each hole, and a NaI scintillation probe was lowered inside the pipe. The probe was encased in a lead shield with a horizontal row of collimating slits on the side. This collimation allows measurement of gamma radiation intensities resulting from contamination within small fractions of the hole depth. Measurements were usually made at 15-cm intervals. If the gamma readings in the hole were elevated, a soil sample was scraped from the wall of the auger hole at the point showing the highest gamma radiation level. The auger hole loggings were used to select locations where further soil sampling would be useful. A split-spoon sampler was used to collect subsurface samples at known depths. In some auger holes, a combination of split-spoon sampling and side-wall scraping was used to collect samples. A comprehensive description of the survey methods and instrumentation has been presented in another report.²

SURVEY RESULTS

Applicable federal guidelines are summarized in Table 1.³ The normal background radiation levels for the northern New Jersey area are presented in Table 2. These data are provided for comparison with survey results presented in this section. All direct measurement results presented in this report are gross readings; background radiation levels have not been subtracted. Similarly, background concentrations have not been subtracted from radionuclide concentrations measured in environmental samples.

Gamma Radiation Levels

Gamma radiation levels measured during a gamma scan of the surface of the property are given in Fig. 1. Gamma exposure rates over the major portion of the property ranged from 9 to 20 μ R/h. These measurements were taken at various locations at the Electric Substation. Levels ranging from 7 to 14 μ R/h occurred at four locations near the trees, shrubs, and grass at the front of the substation. Gamma measurements were also taken at eleven of the twelve systematic and biased soil sample sites. Surface gamma measurements ranged from 9 to 20 μ R/h. Corresponding measurements at 1 m ranged from 10 to 25 μ R/h. Using a lead shielded probe, gamma measurements were taken at these same locations. Surface gamma measurements at 1 m ranged from 2 to 6 μ R/h, and the corresponding measurements at 1 m ranged from 2 to 6 μ R/h. Under certain conditions, extraneous radiation emanating from a source outside the area of concern will confound measurements. For

this reason, shielded readings were taken at several locations to verify that the elevated levels were due to scattered radiation from the storage pile and not from the ground surface. The source of scattered radiation, or "shine," at this site is a storage pile containing significant amounts of residual radioactive material, located at the back of the property and across the railroad tracks.

Systematic and Biased Soil Samples

Systematic and biased soil samples were taken from various locations on the property for radionuclide analyses. Locations of the systematic (S) and biased (B) samples are shown in Fig. 2, with results of laboratory analyses provided in Table 3. Concentrations of 226 Ra and 232 Th in these samples ranged from 0.24 to 1.1 pCi/g and 0.30 to 2.3 pCi/g, respectively. These values are well within applicable DOE guidelines (Table 1). Determinable concentrations of 238 U ranged from 0.56 to 1.1 pCi/g. Radionuclide concentrations ranged from below to slightly above normal background levels for the northern New Jersey area (Table 2).

Auger Hole Soil Samples and Gamma Logging

Varying thicknesses of subsurface soil were sampled from depths of 45 to 185 cm in three of the six auger holes (A) drilled at six separate locations. Auger hole locations from which soil samples were taken are shown in Fig. 2, and the results of analysis of these samples are given in Table 3. Concentrations of 226 Ra and 232 Th in soil samples ranged from 0.65 to 0.95 pCi/g and 0.89 to 1.2 pCi/g, respectively. These values are within applicable DOE guidelines (Table 1). Determinable concentrations of 238 U ranged from 0.84 to 12 pCi/g.

Gamma logging was performed in each of the six auger holes to characterize and further define the extent of possible contamination. The logging technique used here is not radionuclide specific. However, logging data, in conjunction with soil analyses data, may be used to estimate regions of elevated radionuclide concentrations in auger holes when compared with background levels for the area. Following a comparison of these data, it appears that any shielded scintillator readings of 1000 counts per minute (cpm) or greater generally indicate the presence of elevated concentrations of ²²⁶Ra and/or ²³²Th. Data from the gamma profiles of the logged auger holes are graphically represented in Figs. 3 through 8. Readings in auger hole 4 were slightly elevated from 1.5 to 1.7 m, with a maximum of 1098 cpm at 1.7 m. All readings in the other five holes were less than 1000 cpm.

SIGNIFICANCE OF FINDINGS

Measurements taken at the Electric Substation on West Central Avenue indicate scattered radiation, or "shine," from a storage pile containing significant amounts of residual radioactive material, located at the back of the property and across the railroad tracks. Lead-shielded measurements taken on the property show radioactivity in the range of normal background for the northern New Jersey area. Radiological assessments of soil samples from the site demonstrate no radionuclide concentrations in excess of applicable DOE guidelines.

REFERENCES

- W. D. Cottrell, ORNL, to A. J. Whitman, DOE/HQ, correspondence, "Radiological Survey of Private Properties in Lodi, New Jersey" (August 15, 1984).
- T. E. Myrick, B. A. Berven, W. D. Cottrell, W. A. Goldsmith, and F. F. Haywood, Procedures Manual for the ORNL Radiological Survey Activities (RASA) Program, Oak Ridge National Laboratory, ORNL/TM-8600 (April 1987).
- 3. U.S. Department of Energy, Guidelines for Residual Radioactive Material at Formerly Utilized Sites Remedial Action Program and Remote Surplus Facilities Management Program Sites (Rev. 2, March 1987).
- 4. T. E. Myrick, B. A. Berven, and F. F. Haywood, State Background Radiation Levels: Results of Measurements Taken During 1975-1979, Oak Ridge National Laboratory, ORNL/TM-7343 (November 1981).

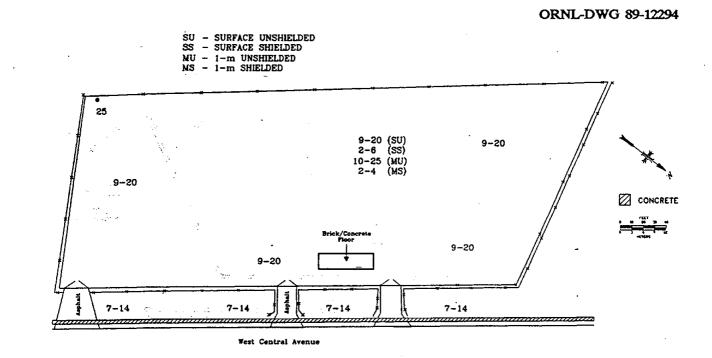


Fig. 1. Gamma radiation levels (μ R/h) measured on the surface at the Electric Substation on West Central Avenue, Maywood, New Jersey (MJ039).

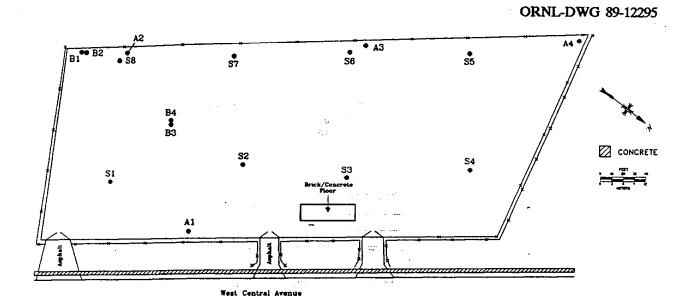
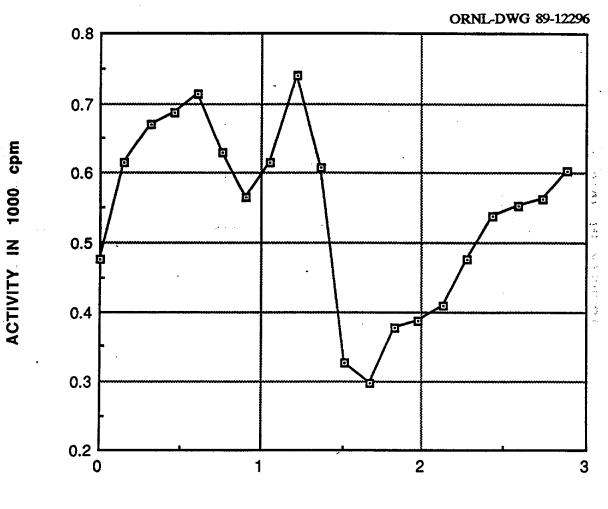


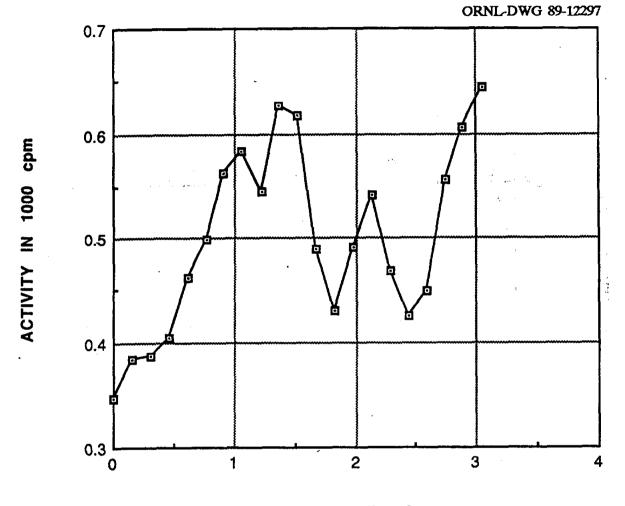
Fig. 2. Diagram showing locations of soil samples taken at the Electric Substation on West Central Avenue, Maywood, New Jersey (MJ039).



No.

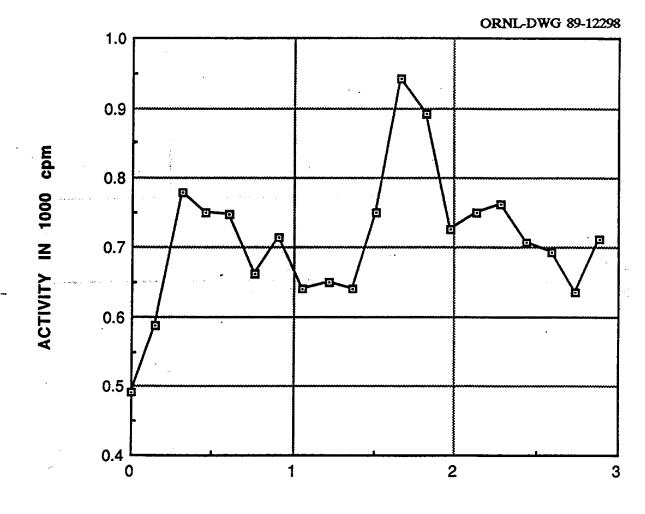


Fig. 3. Gamma profile for auger hole 1 (MJ039A1) at the Electric Substation on West Central Avenue, Maywood, New Jersey.



DEPTH IN METERS

Fig. 4. Gamma profile for auger hole 2 (MJ039A2) at the Electric Substation on West Central Avenue, Maywood, New Jersey.

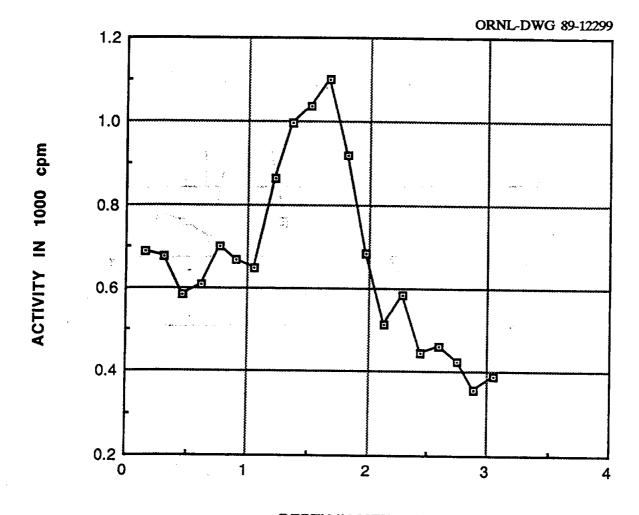


dealer for

-

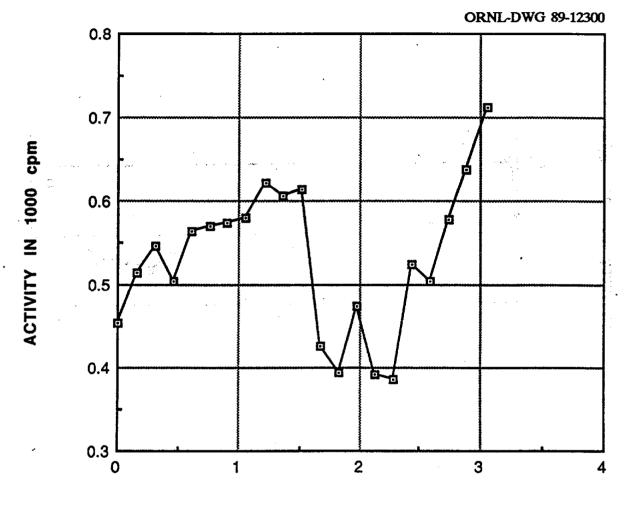
DEPTH IN METERS

Fig. 5. Gamma profile for auger hole 3 (MJ039A3) at the Electric Substation on West Central Avenue, Maywood, New Jersey.



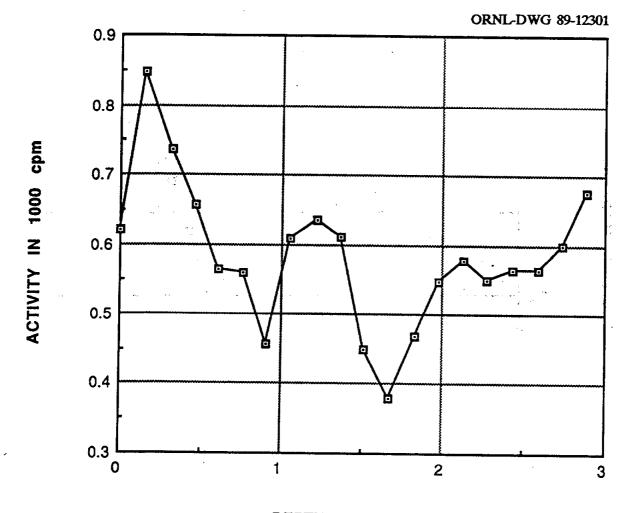
DEPTH IN METERS

Fig. 6. Gamma profile for auger hole 4 (MJ039A4) at the Electric Substation on West Central Avenue, Maywood, New Jersey.



DEPTH IN METERS

Fig. 7. Gamma profile for auger hole 5 (MJ039A5) at the Electric Substation on West Central Avenue, Maywood, New Jersey.



DEPTH IN METERS

Fig. 8. Gamma profile for auger hole 6 (MJ039A6) at the Electric Substation on West Central Avenue, Maywood, New Jersey.

Table 1. Applicable guidelines for protection against radiation^a

Mode of exposure	Exposure conditions	Guideline value
Radionuclide concen- trations in soil	Maximum permissible con- centration of the follow- ing radionuclides in soil above background levels averaged over 100 m ² area ²³² Th ²³⁰ Th ²²⁸ Ra ²²⁶ Ra	5 pCi/g averaged over the first 15 cm of soil below the surface; 15 pCi/g when averaged over 15-cm thick soil layers more than 15 cm below the surface

^aReference 3.

Table 2. Background radiation levels for the
northern New Jersey area

Type of radiation measurement or sample	Radiation level or radionuclide concentration ^a		
Gamma exposure at 1 m above ground surface $(\mu R/h)$	8		
Concentration of radionuclides in soil (pCi/g) ²³² Th ²³⁸ U	0.9 0.9		
²²⁶ Ra	0.9		

^aReference 4.

		Radionu	clide concentratio	on (pCi/g)
Sample ^a	Depth (cm)	²²⁶ Ra ^b	²³² Th ^b	238 Ug
		Systematic sam	ples ^c	······································
S1A S1B S2A S2B S3A S3B S4A S4B S5A S5B S5A S5B S6A S6B S7A S7B S8A S8B	$\begin{array}{c} 0-15\\ 15-30\\ 0-15\\ 0-15$	$\begin{array}{c} 0.73 {\pm} 0.1 \\ 0.67 {\pm} 0.03 \\ 0.49 {\pm} 0.08 \\ 0.51 {\pm} 0.01 \\ 0.48 {\pm} 0.08 \\ 0.35 {\pm} 0.07 \\ 0.35 {\pm} 0.07 \\ 0.38 {\pm} 0.01 \\ 0.56 {\pm} 0.07 \\ 0.45 {\pm} 0.1 \\ 0.32 {\pm} 0.05 \\ 0.46 {\pm} 0.09 \\ 0.24 {\pm} 0.02 \\ 0.45 {\pm} 0.03 \\ 0.34 {\pm} 0.02 \\ 0.38 {\pm} 0.08 \end{array}$	$\begin{array}{c} 0.97 {\pm} 0.03 \\ 0.96 {\pm} 0.05 \\ 1.2 \ \pm 0.06 \\ 0.66 {\pm} 0.02 \\ 1.0 \ \pm 0.2 \\ 0.64 {\pm} 0.07 \\ 0.47 {\pm} 0.02 \\ 0.47 {\pm} 0.02 \\ 0.87 {\pm} 0.08 \\ 0.72 {\pm} 0.03 \\ 0.33 {\pm} 0.04 \\ 0.52 {\pm} 0.04 \\ 0.30 {\pm} 0.03 \\ 0.54 {\pm} 0.05 \\ 0.42 {\pm} 0.04 \\ 0.82 {\pm} 0.09 \end{array}$	$ \begin{array}{c} < 3.1 \\ < 3.8 \\ 1.0 \pm 0.7 \\ < 1.7 \\ < 1.4 \\ 1.1 \pm 0.9 \\ < 1.7 \\ < 1.6 \\ < 1.5 \\ < 1.5 \\ < 1.5 \\ < 1.6 \\ 0.56 \pm 0.6 \\ < 2.3 \\ < 4.0 \\ < 3.3 \\ < 1.3 \end{array} $
$Biased \ samples^d$				
B1A B1B B2 B3A B3B B4	0-15 15-30 0-15 0-15 15-30 0-5	$\begin{array}{c} 0.48 {\pm} 0.09 \\ 0.46 {\pm} 0.03 \\ 1.1 \ \pm 0.3 \\ 0.78 {\pm} 0.01 \\ 0.75 {\pm} 0.04 \\ 0.52 {\pm} 0.03 \end{array}$	$\begin{array}{c} 0.77 \pm 0.1 \\ 0.69 \pm 0.04 \\ 2.3 \ \pm 0.3 \\ 1.1 \ \pm 0.02 \\ 1.0 \ \pm 0.1 \\ 2.2 \ \pm 0.08 \end{array}$	<0.72 <4.0 <1.9 <1.9 <1.5 <0.75
Auger samples ^e				
A1 A2 A4A A4B	$\begin{array}{r} 45-60\\ 135-150\\ 150-165\\ 165-185\end{array}$	$\begin{array}{c} 0.70 {\pm} 0.03 \\ 0.65 {\pm} 0.06 \\ 0.94 {\pm} 0.02 \\ 0.95 {\pm} 0.03 \end{array}$	$\begin{array}{c} 0.99 \pm 0.06 \\ 0.89 \pm 0.02 \\ 1.1 \ \pm 0.04 \\ 1.2 \ \pm 0.05 \end{array}$	0.84 ± 0.7 12 ± 1 < 3.3 < 1.8

Table 3. Concentrations of radionuclides in soil at the Electric Substation on West Central Avenue, Maywood, New Jersey (MJ039)

^aLocations of soil samples are shown on Fig. 2.

^bIndicated counting error is at the 95% confidence level $(\pm 2 \sigma)$.

^cSystematic samples are taken at locations irrespective of gamma radiation levels.

^dBiased samples are taken from areas shown to have elevated gamma exposure rates.

^eAuger samples are those taken from holes drilled to further define the depth and extent of radioactive material. Holes are drilled where the surface may or may not be contaminated.

ORNL/RASA-88/82

INTERNAL DISTRIBUTION

B. A. Berven
R. F. Carrier
W. D. Cottrell
A. G. Croff
J. W. Crutcher
6-10. R. D. Foley
11. L. M. Floyd
12. S. V. Kaye

P. Y. Lu
P. T. Owen
15-17. R. E. Swaja
J. K. Williams
IR&A Publications Office
Laboratory Records - RC
Central Research Library
Y-12 Technical Library

EXTERNAL DISTRIBUTION

- 23. J. D. Berger, Oak Ridge Associated Universities, P. O. Box 117, Oak Ridge, TN 37831
- 24. R. W. Doane, Eberline, Inc., 800 Oak Ridge Turnpike, Oak Ridge, TN 37831
- 25. J. J. Fiore, U.S. Department of Energy, 19901 Germantown Road, Germantown, MD 20874
- 26–28. G. K. Hovey, Bechtel National, Inc., 800 Oak Ridge Turnpike, Oak Ridge, TN 37831
 - 29. L. R. Levis, Roy F. Weston, Inc., 20030 Century Blvd., Germantown, MD 20874
 - 30. G. P. Turi, U.S. Department of Energy, 19901 Germantown Road, Germantown, MD 20874
 - 31. J. W. Wagoner, U.S. Department of Energy, 19901 Germantown Road, Germantown, MD 20874
- 32-34. Andrew Wallo III, U.S. Department of Energy, 19901 Germantown Road, Germantown, MD 20874
 - 35. Office of Assistant Manager, Energy Research and Development, Oak Ridge Operations Office, P.O. Box 2001, Oak Ridge, TN 37831-8600
- 36-37. Office of Scientific and Technical Information, U.S. Department of Energy, P.O. Box 62, Oak Ridge, TN 37831